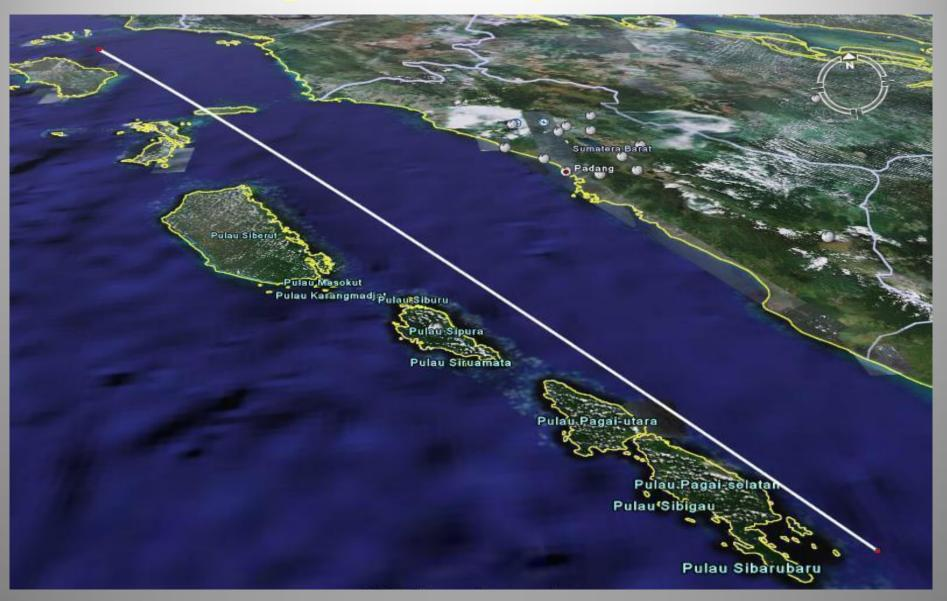


Cross Curriculum priorities

Asia and Australia's engagement with Asia



Padang to Tua Pajet 150kms



General capabilities

Intercultural understanding




A log makes a bridge. railing and a container to carry arrows.

Bamboo makes a









The world is my homeland



Where SurfAid can be studied

Year 9 - Unit 2: Geographies of interconnections

 The effects of people's travel, recreational, cultural or leisure choices on places, and the implications for the future of these places





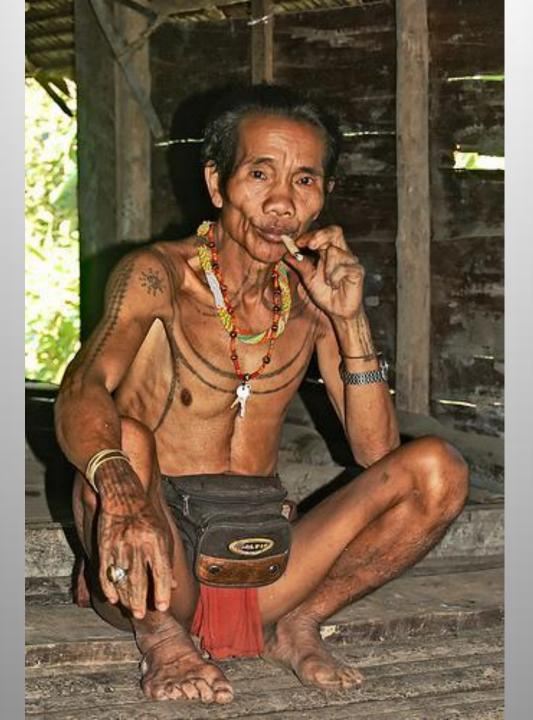














Year 10 - Unit 2: Geographies of human wellbeing

The role of international and national government and non-government organisations' initiatives in improving human wellbeing in Australia and other countries







Current programs

Mentawai

- Long term recovery MCH WATSAN
- MCH + WATSAN
- Malaria
- Emergency preparedness
- Nias
 - MCH + WATSAN
 - Emergency preparedness
- Other areas
 - Banyak, Singkil. Bima Sumbawa



SEJAHTERA MASYARAKAT / SEHAT IBU ANAK PROSPEROUS COMMUNITES / HEALTHY MOTHERS & CHILDREN SURFAID















11

Handwashing campaigns

Revitatise posyandu

SAN

Cooking class



Malaria Free Project

S BES. 2004



Learning about the causes of Malaria

Emergency drills and simulations



Evacuation roads

SurfAid Schools Program



HOME	SOCIAL	MY FREE RESOURCES	
Teaching units	Facebook	create a free FREE account	refer a teacher
Quick lessons	Twitter	register your club	event calendar
Clubs	Instagram		
Multi-media	Vimeo	usemame passwor	LOGIN
Events	Tumblr	Forgot your login details?	Remember Me
About Us	Blog	Subscribe to SURFAID news	
Contact Us		email address	SUBMIT



BROWSE OUR FREE TEACHING RESOURCES

Search here for teaching resources highlighting SURFAID's work in West Sumatra, Indonesia. Suitable for ages 9 – 18 and written by teachers from Australia, New Zealand and the US.

SEARCH

- All Catalogs	0
	1.12

SORT BY

Default	4

KEY WORDS



Year 7 - Unit 1: Water in the world

• The economic, cultural, spiritual and aesthetic value of water for people, including **Aboriginal and Torres Strait Islander** Peoples and peoples of the Asia region.

Year 7 - Unit 1: Water in the world

 The causes, impacts and responses to an atmospheric or hydrological hazard

Year 7 - Unit 2: Place and liveability

- The influence of accessibility to services and facilities on the liveability of places
- The strategies used to enhance the liveability of places, especially for young people, including examples from Australia and Europe

Year 8 - Unit 1: Landforms and landscapes

 The causes, impacts and responses to a geomorphological hazard

Year 6 Level Description

 A diverse and connected world takes a global view of geography and focuses particularly on the concepts of <u>place</u> and interconnections.

Year 2

 The connections of people in Australia to other places in Australia, the countries of the Asia region, and across the world